






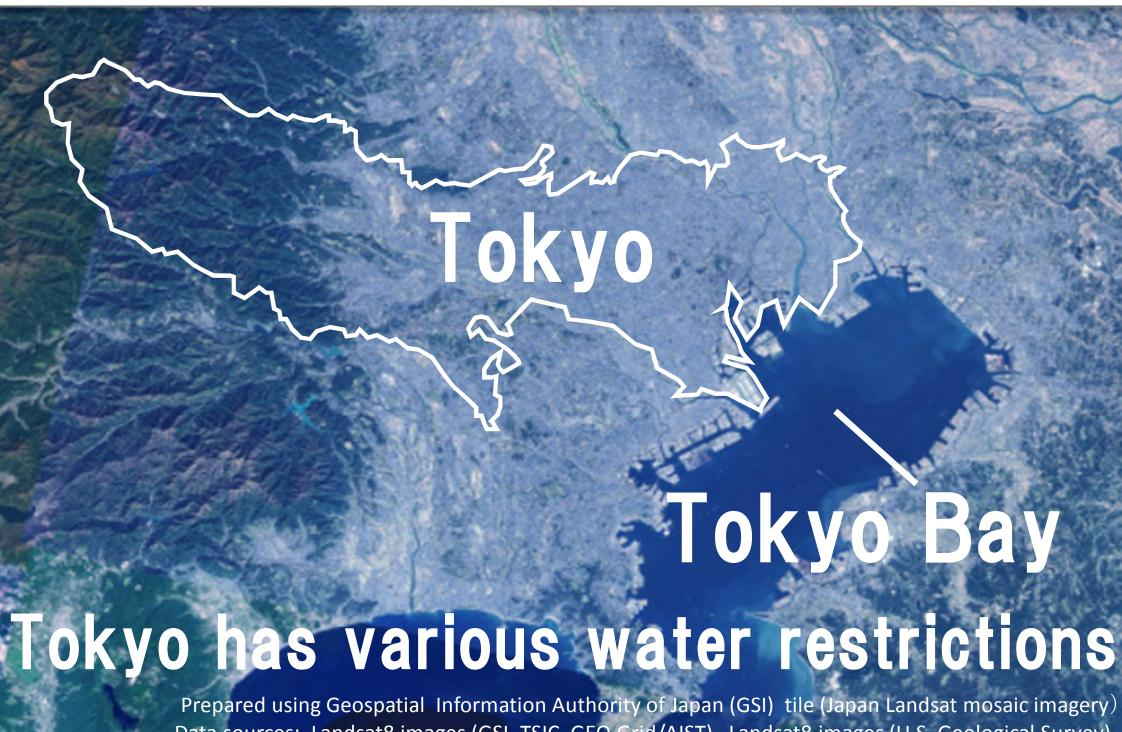
Share policies and know-how











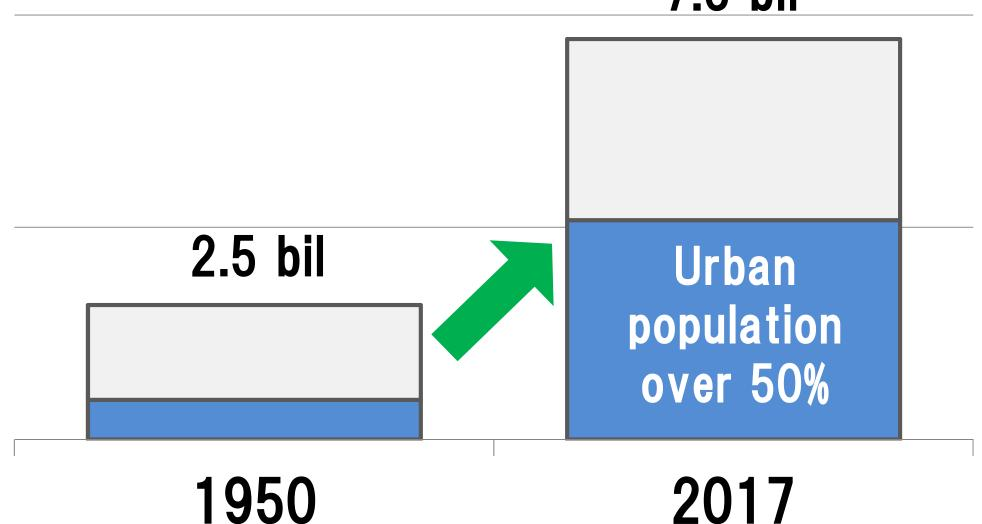
Prepared using Geospatial Information Authority of Japan (GSI) tile (Japan Landsat mosaic imagery)

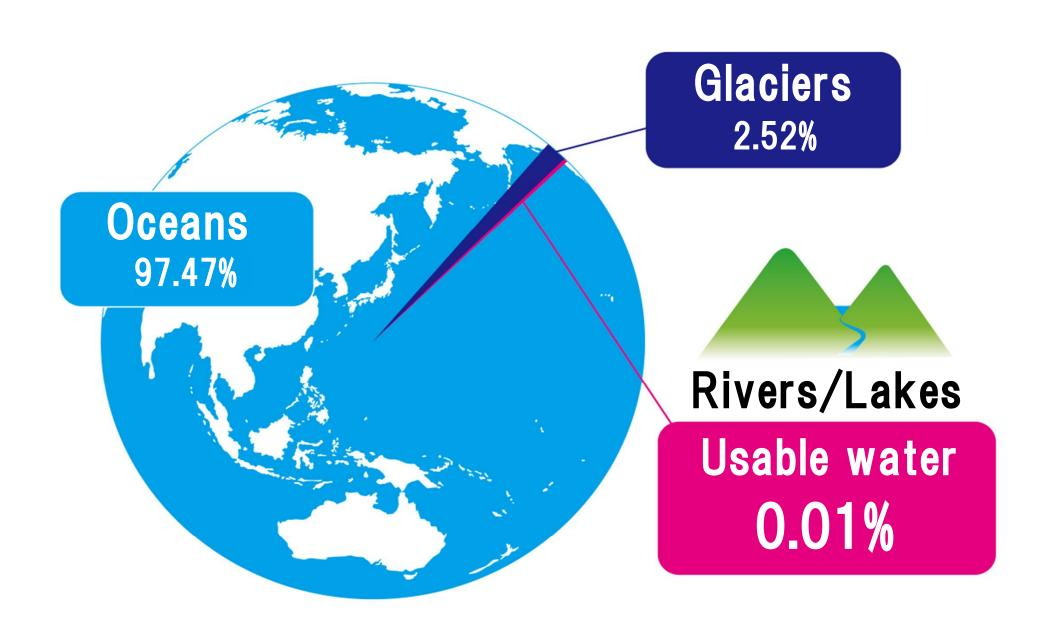
Data sources: Landsat8 images (GSI, TSIC, GEO Grid/AIST), Landsat8 images (U.S. Geological Survey),

Bathymetric charts (GEBCO)

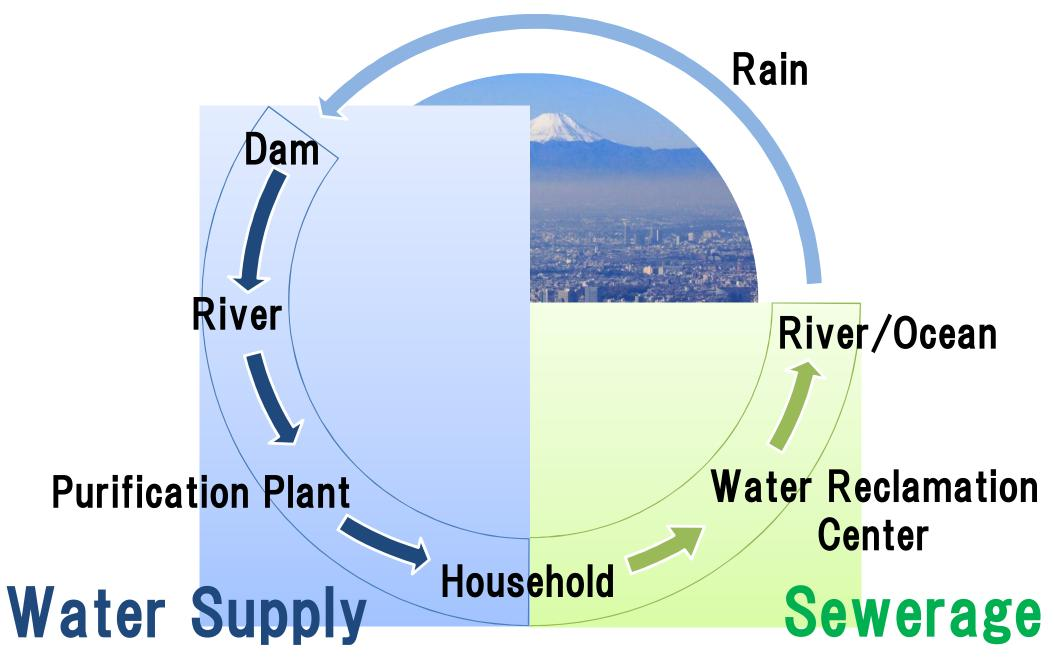


Global population increase and urbanization 7.5 bil





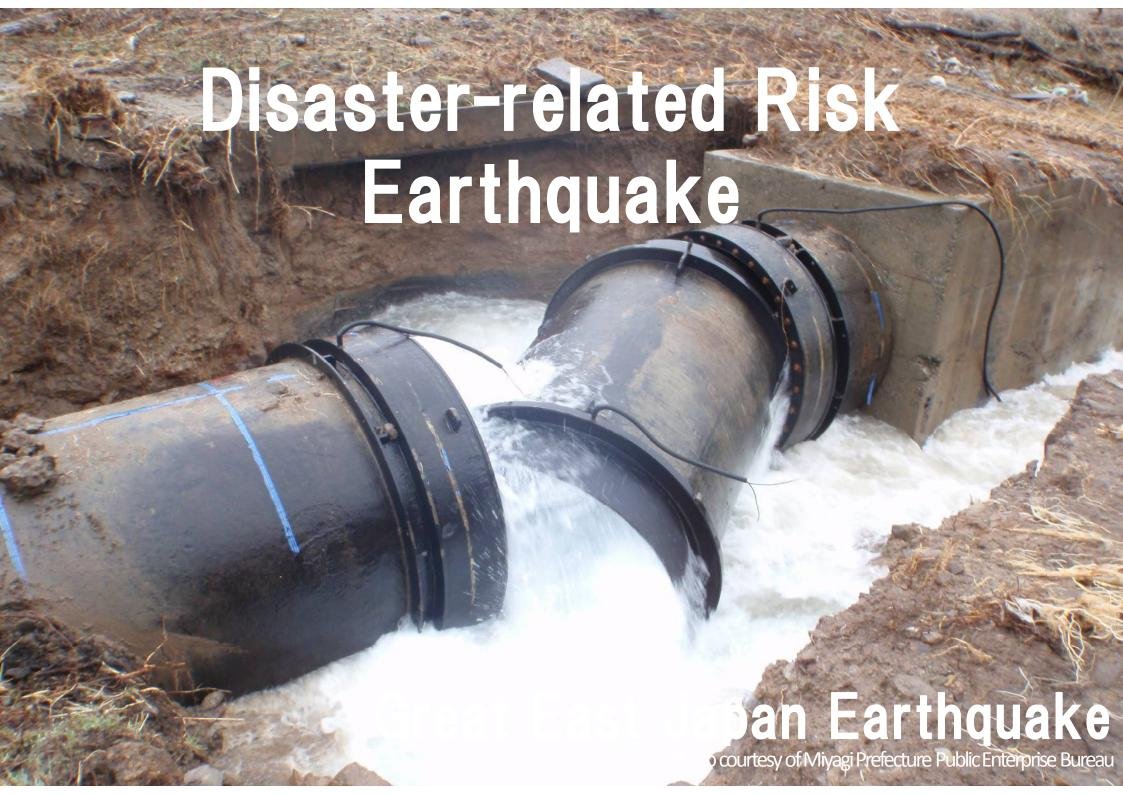
Urban water cycle

















MReduce

Recycle

'MOTTAINAI'



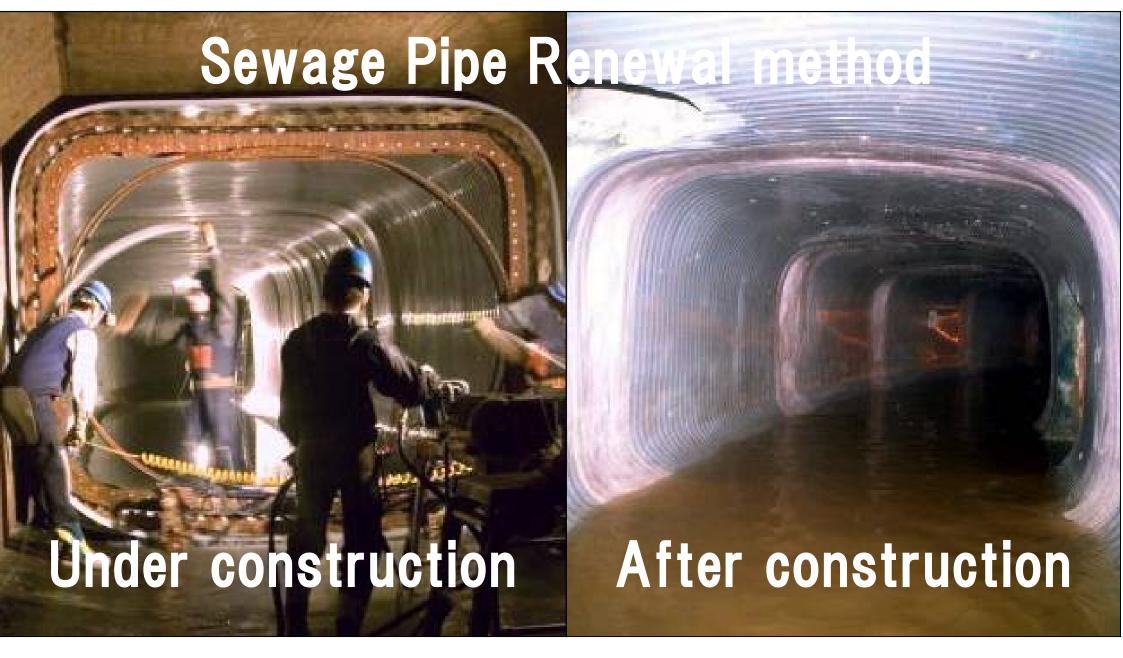


Advanced Technologies and Skills

44 3%


- Effective use of water resources
- Reduce CO2 emissions

Advanced Technologies and Skills





Three Cities to Create a New Tokyo



Safe City

Diverse City

Diverse City

Smart City



For a Smart Water System

Olympic and Paralympic Legacy

Smart Meter

Trial Project
Smart Meter
+
Smart Grid

SMART WATER SYSTEM

2022

2025

RESILIENCE SUSTAINABILITY

